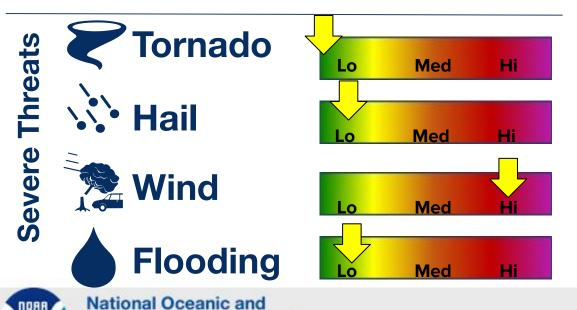
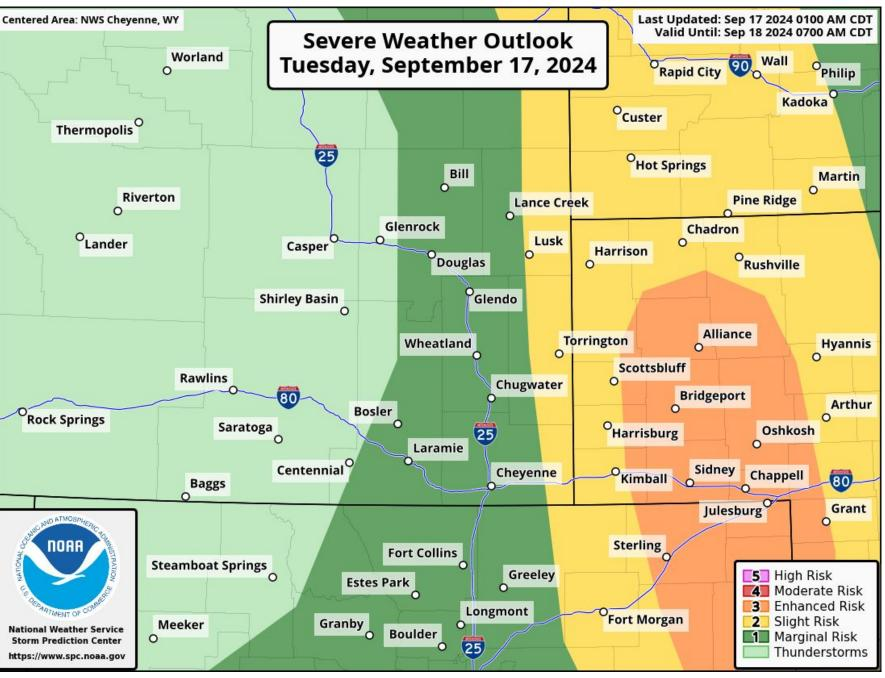
# **Severe Weather Expected Today**

## Enhanced Risk (Level 3/5) for portions of Southeast WY & Western NE

- Key Points:
  A strong cold front will push across southeast Wyoming and western Nebraska this afternoon and evening.
- A line of strong to severe storms in the form of a Derecho is expected to form along the cold front. The main concern with this line will be strong to potentially damaging winds, <u>with</u> <u>gusts over 75 MPH possible</u>. Highest confidence of this occurring is in western NE.
- Windy conditions will likely persist behind the front, with **High Wind Watches and Warnings** in effect for portions of southeast Wyoming.



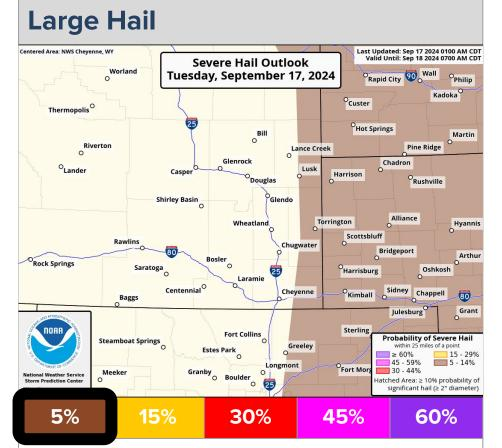


Atmospheric Administration

## September 17, 2024 5:01 AM

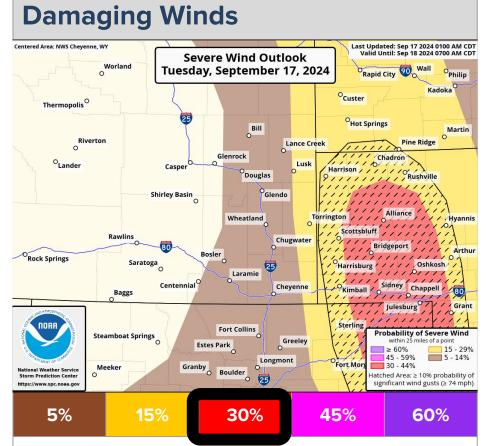
**Severe Weather Hazards** 

## **Probabilities of Each Severe Weather Element**



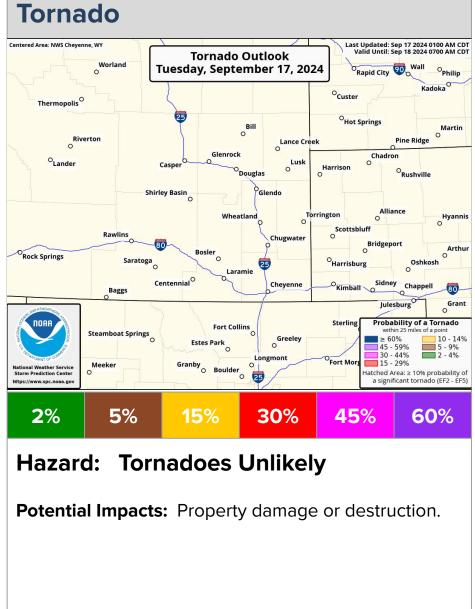
## Hazard: Sub-Severe Hail Possible

Potential Impacts: Minimal damage to vehicles, homes, property. Agricultural damage possible.



## Hazard: 70+ MPH Winds

Potential Impacts: Tree damage possible, power line damage possible, minor shingle damage possible, outdoor furniture and loose object blown around, crop damage possible near the strongest storms.

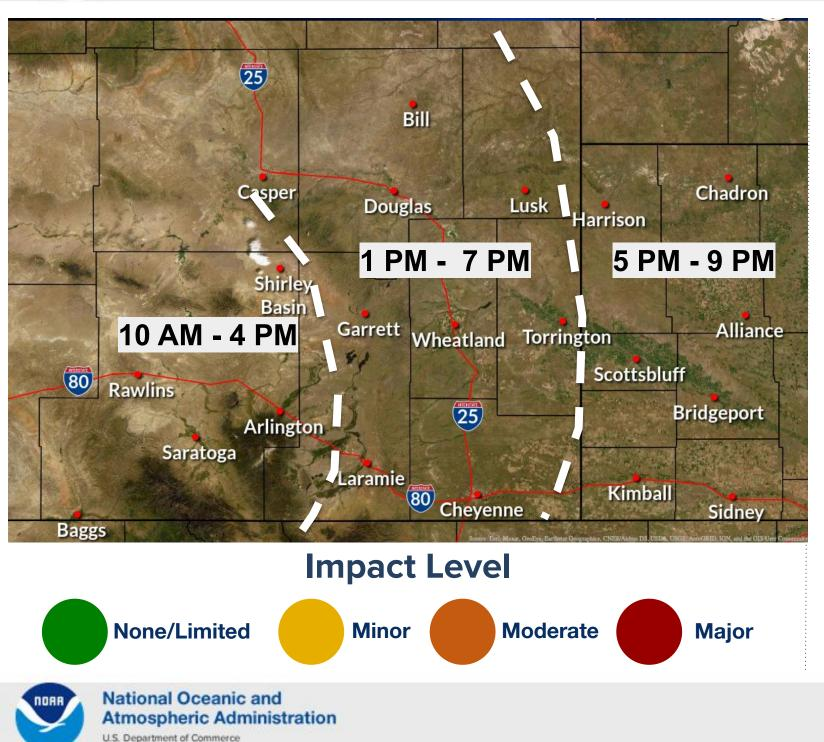




## **September 17, 2024** 5:01 AM

**Severe Weather Hazards & Timing** 

## A Closer Look at What's Expected and When It May Occur





Main window for strongest storms in SE Wyoming will be from 12 PM through 6 PM Tuesday afternoon

## **Severe Weather Timing in NE Panhandle**



Main window for strongest storms in the Nebraska Panhandle will be from 5 PM through 9 PM Tuesday evening.

## **September 17, 2024** 5:01 AM

## **4 PM** 6 PM **8 PM**

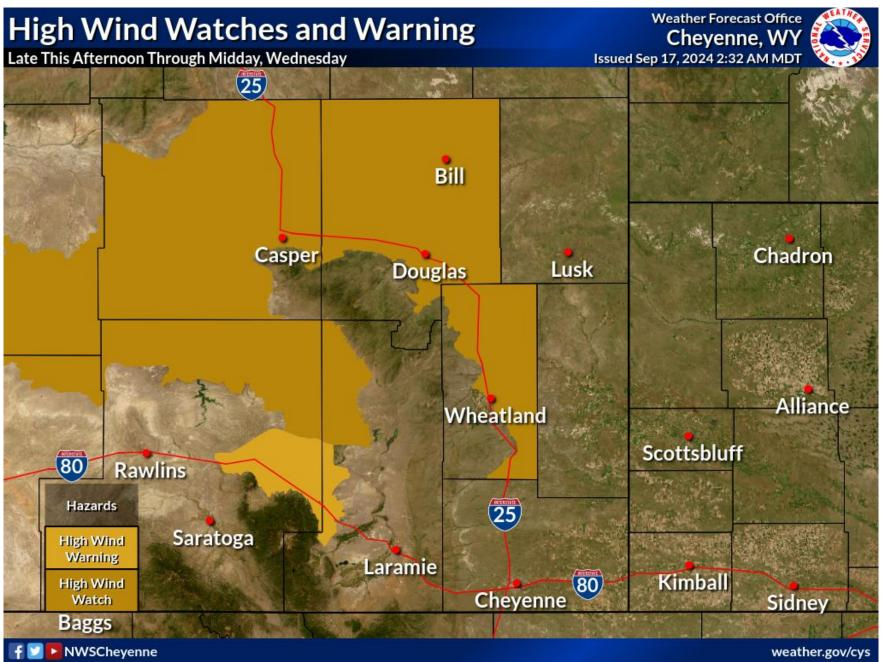
## **8 PM** 10 PM 12 AM



# Winds Persist Behind the Front

## **High Wind Warning & Watches Remain in Effect**

- High Wind Warning & Watches are in effect  $\rightarrow$ for portions of southeast Wyoming.
- Strong winds will exist behind the cold front,  $\rightarrow$ with the strongest winds expected late Tuesday night into Wednesday morning.
- Arlington/Elk Mountain Area  $\rightarrow$ 
  - In effect from 12 PM Tuesday until 12 PM Wednesday.
  - Southwest winds with gusts up to 70 MPH possible.
- Converse/Platte County & northern  $\rightarrow$ Carbon/Albany County
  - In effect from 12 AM Wednesday until 12 PM Wednesday.
  - Southwest winds with gusts up to 60 MPH possible.
- Impacts mainly to transportation. Strong cross  $\rightarrow$ winds will be hazardous to light weight or high profile vehicles, including campers and tractor trailers.





## **September 17, 2024** 5:01 AM

# **Additional Resources:**



Latest Version of the Briefing **Packet** 

Latest Updated Hazard **Information** 



Radar Imagery



**Storm Prediction Center's** Latest Mesoscale Discussion



Live-updating Point Forecast Click on the map to select your location, or use the search bar to type in your city name or coordinates





**Storm Prediction Center -Fire Weather Outlooks** 







NWS Safety Information







# Spending Time Outdoors?



**BE AWARE OF THE FORECAST** HAVE A WAY TO GET WARNINGS



TAKE ACTION WHEN YOU NEED TO

# Have Questions? Contact Us!



307-772-2468 or 1-800-269-6220





nws.cheyenne@noaa.gov



# KNOW WHERE THE NEAREST SHELTER IS

weather.gov/safety/thunderstorm



**US National Weather Service Cheyenne**